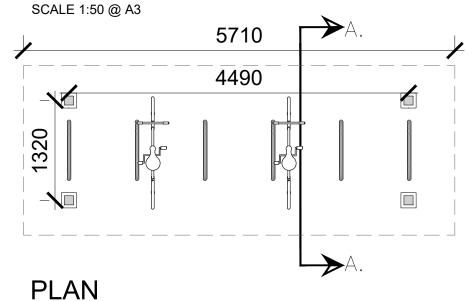
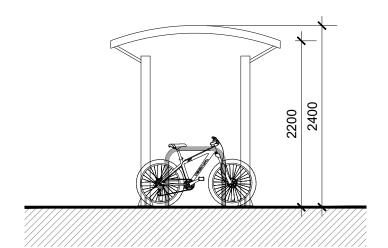


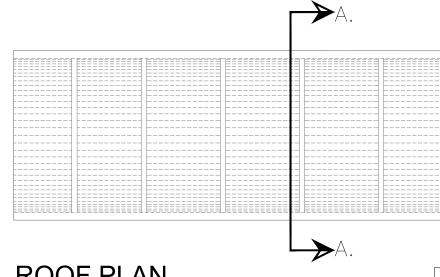
FRONT ELEVATION





SECTION A-A

SCALE 1:50 @ A3





ROOF PLAN

SCALE 1:50 @ A3

BIKE STORE IMAGE

Note

Orientation and levels vary. Please refer to Site Plan (drawing no. 23107/P/003) for orientation.

SCALE 1:50 @ A3

PROPOSED COVERED BIKE STORE - 12 BIKES

SCALE 1:50 @ A3



Visitors Spaces

(1 space per 5 housing units, 1 space per 2 type M and N apartment units) - 71no. bike spaces required

-180no. bike spaces required 192no. spaces provided (Secure)

BIKE PARKING SCHEDULE

1/2/3 Bed Mid Townhouse / Bungalow / Apt.+Duplex Type M and N Units (1 space per bedroom) - 151no. bike spaces required *Semi-detached, End Townhouse/Bungalow, and End GF Apartment units have direct access to allocated GF private amenity space and can utilise this for bike storage 69 X 3no. spaces (Secure)

Total = 207no. spaces Meets standards set out in the 'Sustainable and Compact Settlements' Guidelines 2024 **Duplex Apartment Type K Spaces** (1 space per bed + 1 space per 2 Apt units) *Apartment Type J units have direct access to allocated GF

84no. spaces (Covered)

Creche Spaces

*Spaces provided in covered store, please refer to drawing no. 23107/P/010C for layout.

> 12no, spaces (Covered) 3no. Cargo Bike spaces (Secure)

TOTAL BIKE PARKING PROVIDED = 498no.

 date
 rev
 name
 chk
 note

 09.10.24
 P1
 MP
 EJG
 ISSUE FOR PLANNING

DO NOT SCALE. WORK TO FIGURED DIMENSIONS ONLY.
ALL EXISTING DIMENSIONS TO BE CHECKED ON SITE.
DRAWN ON AUTOCAD R2004 AT DEADY GAHAN ARCHITECTS LTD
LAYERS ON THIS DRAWING COMPLY WITH BS 1192: PART 5

Drawing title

PROPOSED RESIDENTIAL DEVELOPMENT

AT CASTLE PARK, CASTLELANDS (TOWNLAND), MALLOW